Uncertainties over the Starting Line? Challenges in the Definition of Territorial Sea Baselines

Professor Clive Schofield Director of Research Australian National Centre for Ocean Resources and Security

VISIONARY / PASSIONATE / DYNAMIC CONNECT: UOW





Baselines depend on sovereignty over coastal territory...



The land dominates the sea and it dominates it by the intermediary of the coastal front.

Prosper Weil, 1989.

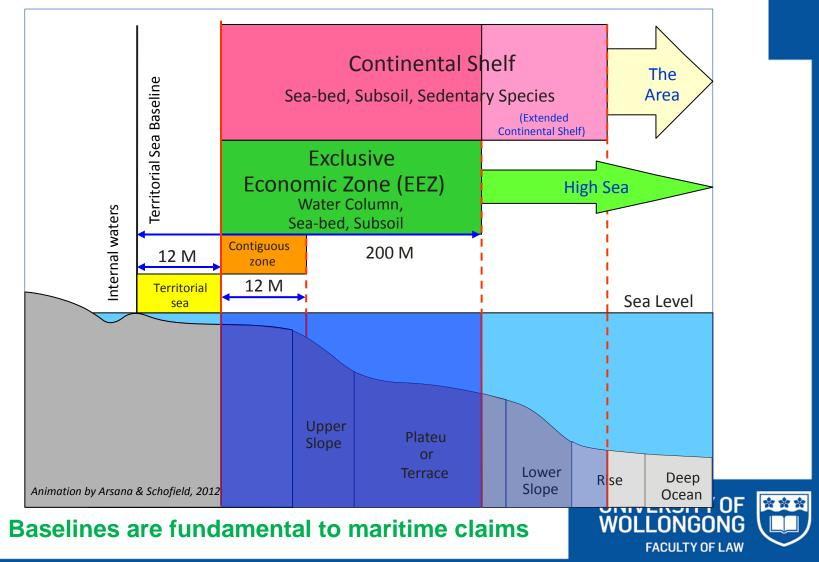


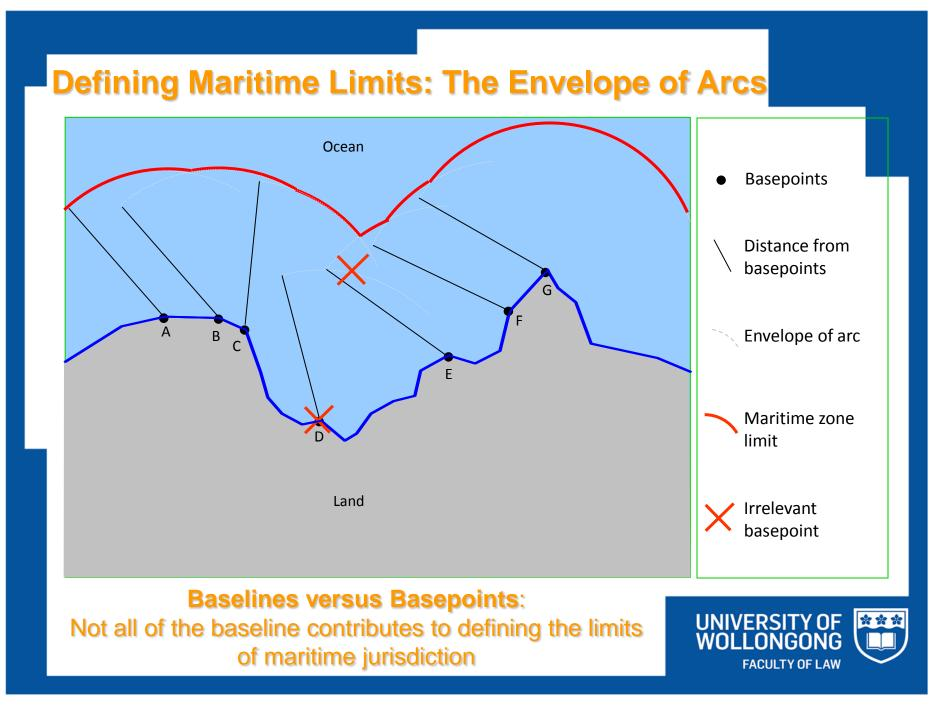
The Importance of Baselines

- Define the land/sea interface
 - The 'boundary' of territory at the coast
- Fundamental to maritime claims
 - Defines the land/sea interface
 - Provide the starting point for claiming maritime zones
 - Provide basepoints for generation of limits of national maritime claims



Baselines and Maritime Zones

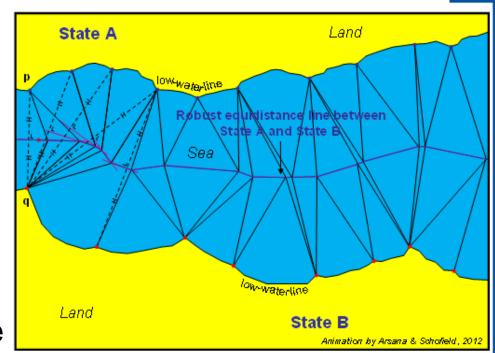




The Importance of Baselines

Fundamental to maritime boundary delimitation

- Determine basepoints for construction of equidistance lines
- Equidistance lines often used at least as the starting point for maritime delimitation
- Majority of maritime boundary agreements based on equidistance
- BUT: selectivity over use of certain basepoints in recent cases



Source: TALOS Manual (5th edition, October 2012)



Where does the Land End and the Sea Begin? "Normal" Baselines

1958 Convention on the Territorial Sea and the Contiguous Zone, Article 3

LOSC, Article 5

Article 5 of the LOSC states:

Except where otherwise provided in this Convention, the normal baseline for measuring the breadth of the territorial sea is the low-water line along the coast as marked on large-scale charts officially recognised by the coastal State.

- In effect a State's default baseline
- Key issue: what is meant by the term "low-water line"



Reefs

LOSC, Article 6

In the case of islands situated on atolls or of islands having fringing reefs, the baseline for measuring the breadth of the territorial sea is the seaward low-water line of the reef, as shown by the appropriate symbol on charts officially recognized by the coastal state.

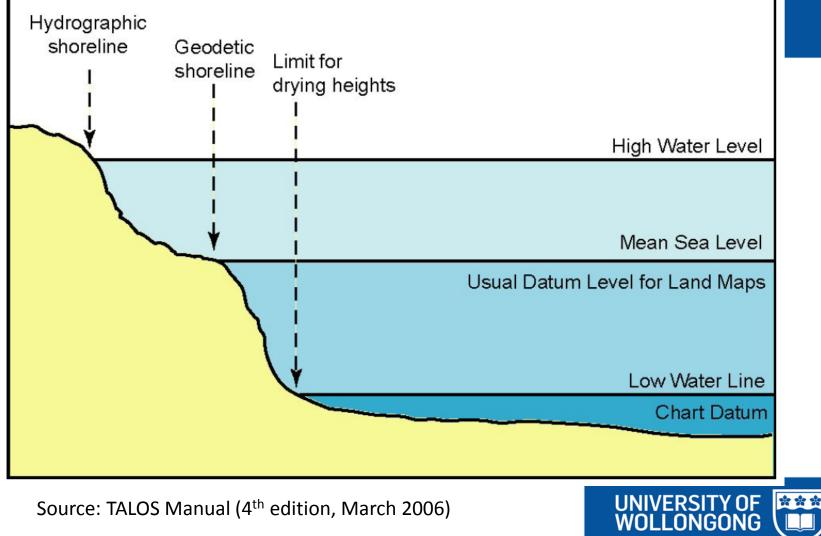


The Meaning of "Low-water Line"

- Low-water line dependent on choice of vertical datum
- Vertical datum = level of reference for vertical measurements (depths, height of tide, elevations) – the 'zero' line
- Many options Lowest Astronomical Tide (LAT) recommended for charts by the International Hydrographic Organization (IHO)



Vertical Datums



FACULTY OF LAW

Impact on Baselines, Basepoints and Maritime Claims

- States tend to prefer the lowest low-waterline possible
- If lower vertical datum/low-water line then:
 - normal baseline advanced further 'down the beach'
 - Iand territory/internal waters increased
 - maritime zones potentially increased
 - potential impacts on islands and low-tide elevations
- BUT:
 - especially significant if the gradient of the shore is shallow
 - less significant further offshore
- Critically, conservative vertical datums favoured by chartmakers for the sake of safety of navigation



Dynamic Coasts

- It has long been understood that coastlines move over time
 - Deposition can lead to the coast extending further offshore
 - Erosion can lead to the shoreline retreating inland
 - especially where the coast is composed of soft sediments, shelves gently or the tidal range is great
- Charts only ever a 'snapshot in time'
 - Position of the low-water line may in fact have changed by the time a resurveyed and updated chart is published
 - A particularly "woolly" or ambiguous "boundary"



Ambulatory Baselines and Shifting Limits

- Maritime claims predominantly measured from "normal" low-water line baselines
- Such baselines can be "ambulatory" unstable and subject to sometimes rapid change
- Implications for:
 - Extent and limits of maritime claims
 - Dramatic horizontal shifts to normal baselines possible from slight changes to sea level vertically
 - Enforcement issues
 - Delimitation of maritime boundaries
- Exacerbated by sea level rise?



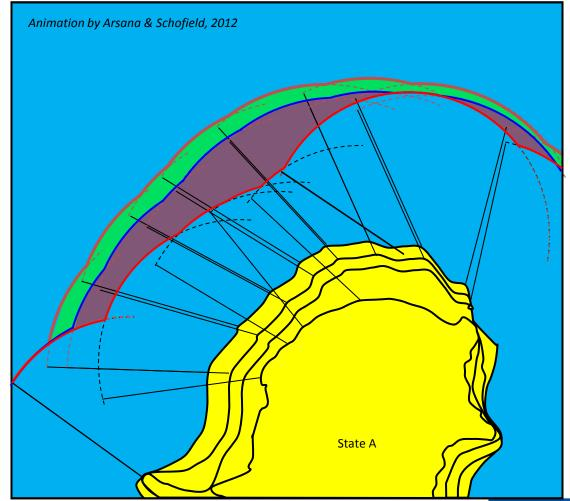
Potential Impacts of Sea Level Rise

Seaward impacts: Changes to baselines and maritime limits Dramatic horizontal shifts to normal baselines possible from slight changes to sea level vertically

Landward impacts: Coastal areas less habitable



Shifting Maritime Limits





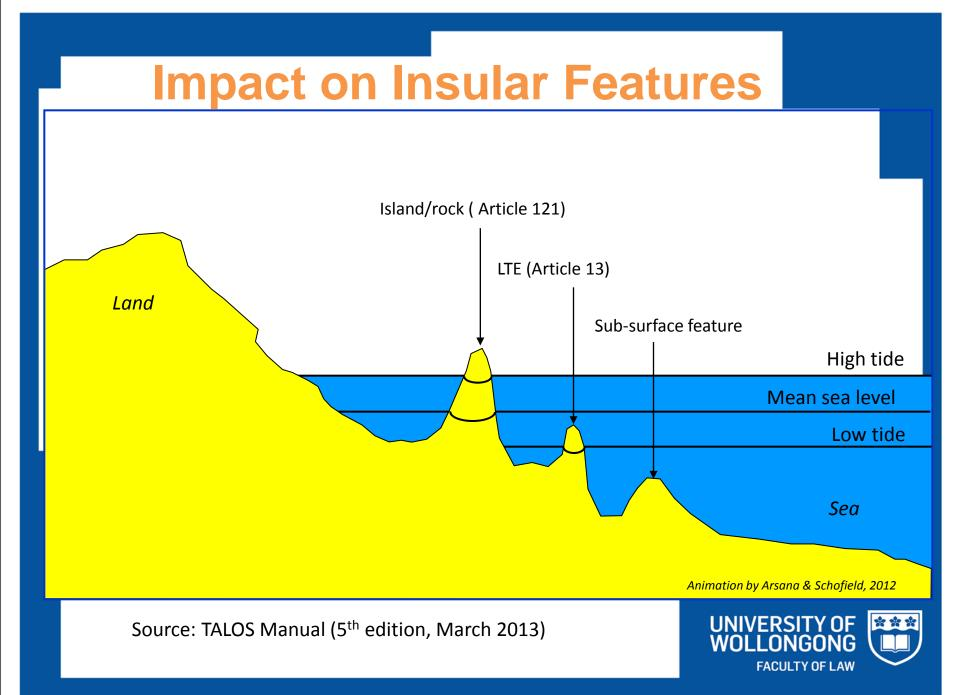
Implications for Islands

- Sea level rise may impact on insular status
- The Regime of Islands provides for two types of islands:
 - Islands capable of extended maritime claims
 - "Rocks" that "cannot sustain human habitation or economic life of their own" cannot

• Questions:

- If sea level rises and an island is rendered uninhabitable should it be reclassified as a "rock"?
- Impact on capacity to generate claims to maritime jurisdiction





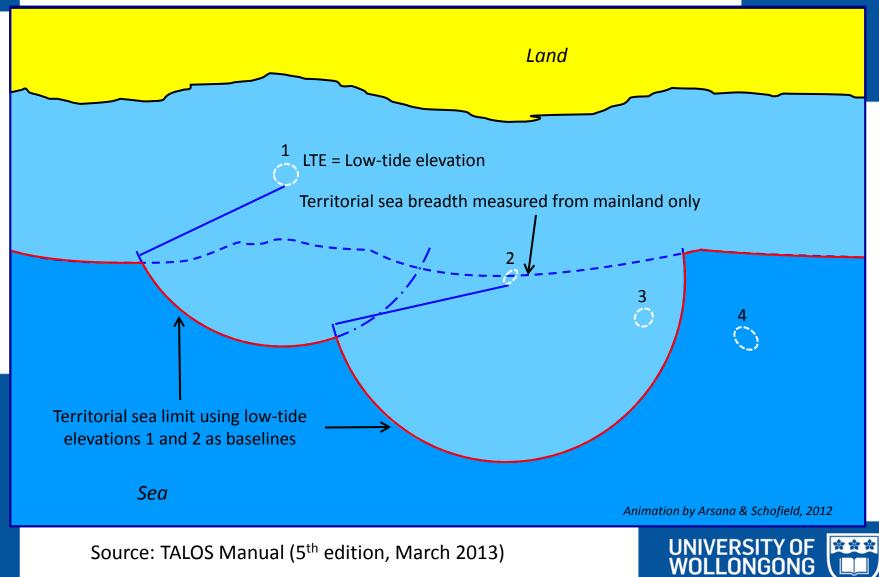
Low-tide Elevations (LTEs)

Article 13 Low-tide Elevations

- 1. A low-tide elevation is a naturally formed area of land which is surrounded by and above water at low tide but submerged at at high tide. Where a low-tide elevation is situated wholly or partly at a distance not exceeding the breadth of the territorial sea from the mainland or an island, the low-water line on that elevation may be used as the baseline for measuring the breadth of the territorial sea.
- 2. Where a low-tide elevation is situated at a distance exceeding the territorial sea from the mainland or an island, it has no territorial sea of its own.
- So-called "parasitic basepoints"
- Can be used as basepoints if wholly or partially within 12nm of an above high-tide feature
- Especially vulnerable to change



Influence of LTEs



FACULTY OF LAW

Response Options

• Do Nothing?

- Planned retreat and relocation
- Example: Cateret Islands, Papua New Guinea
- Lohachara Island, India
- South Talpatty/New Moore



Holding the Line

- The traditional response where coastal territories are under threat: Protect/stabilise the coast
- Sea defences and coastal engineering works
 - Sea walls, groynes, wave reduction structures
- Potential for unintended consequences
 - Altered flow regimes resulting in erosion/deposition
- Appropriate to protect critical basepoints?
- Unrealistic elsewhere?
- Fanafuti, Tuvalu: Physical defences unrealistic?
 - 54kms of sea defences required to protect 2.5km² of land
- What are the alternatives?



Alternative Physical Responses

- Reclamation works
 - Building up islands and coasts
- Soft engineering and ecological solutions
 - revegetation
 - dune stabilisation
 - artificial wetlands
 - "speed bumps" off the Louisiana coast



Legal and Policy Options

- Choice of chart
- Use of other types of baseline
- Baselines and unstable coasts
- Declaring and fixing normal baselines
- Fixing Maritime Limits
- Delimiting maritime boundaries



Fixing the Normal Baseline: Choice of Chart

- The last part of Article 5 states that the normal baseline is the low water line as shown on: "...large-scale charts officially recognised by the coastal State"
- Choice of chart appears to be left up to the coastal State
- Can a coastal State therefore choose a chart that is advantageous to it?
- What if there is a difference between the low water line shown on the chart and reality?



Fixing Ambulatory Baselines on Unstable Coasts

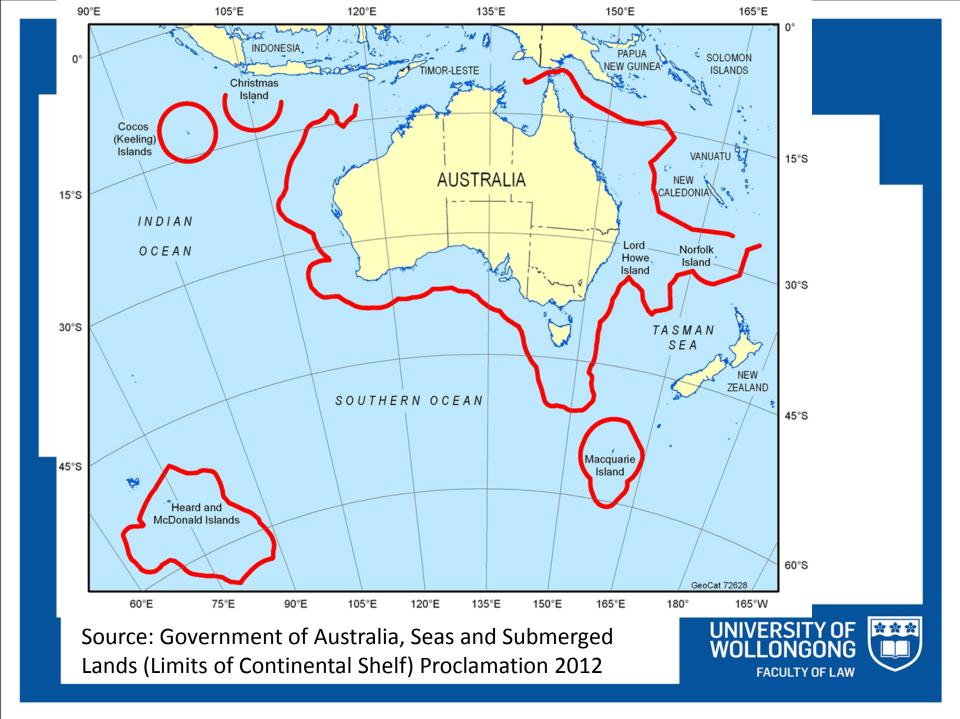
- The drafters of the Convention did not anticipate sea level rise
- However, where faced with uncertainty over the stability of the coastline, they were not adverse to fixed baselines
 - Article 7(2) allows straight baselines to be used "Where because of the presence of a delta and or natural conditions the coastline is highly unstable
- But: Connection to the low water line still required



Fixing Limits and Boundaries

- Once agreed maritime boundaries remain fixed even though the baselines used to construct them may regress
 - Only a partial fix limits as well as boundaries required to define maritime zones
 - What if the territory in question disappears entirely?
 - The outer limits of the continental shelf may also be fixed as "final and binding"





Altering the Rule?

- Change or adapt the current regime:
 - Allow baselines/limits to be fixed
- Provides the advantage of certainty and the preservation of existing maritime claims
- But: Divergence between claimed baselines/limits and reality over time
- Unilateral action the most likely way forward?

